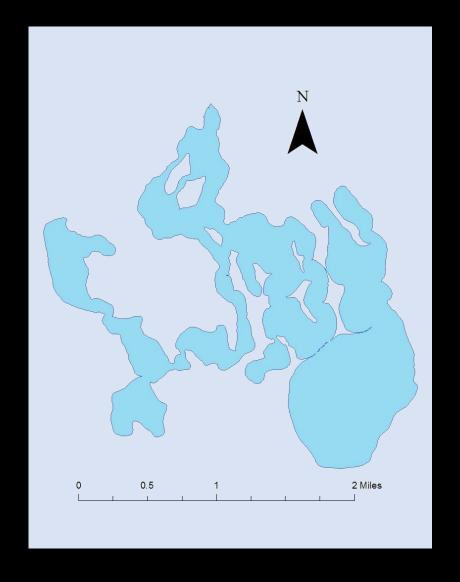




Study area

- Big Mantrap
 - 1,617.69 acres
 - 26.30 miles of shoreline

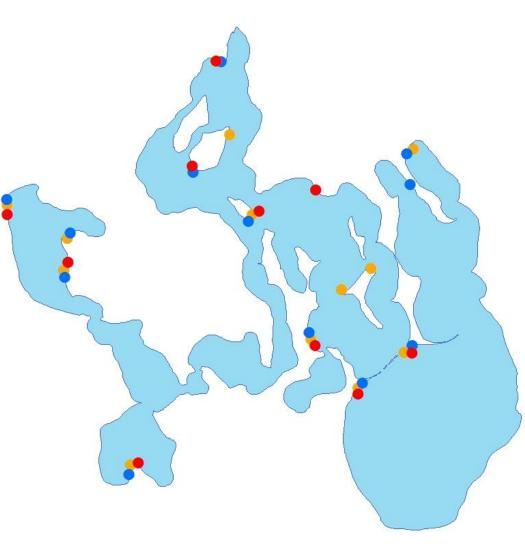




Methods

- 10 nets 2015
- 12 nets 2016
- 12 nets 2017








40 (2015), 45 (2016), 48(2017)

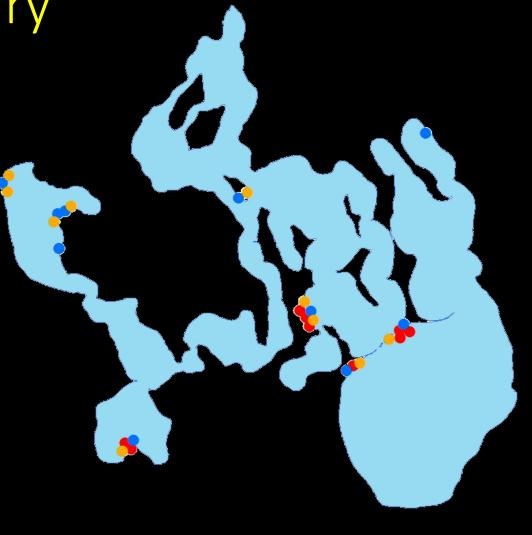
• 10 female Muskellunge




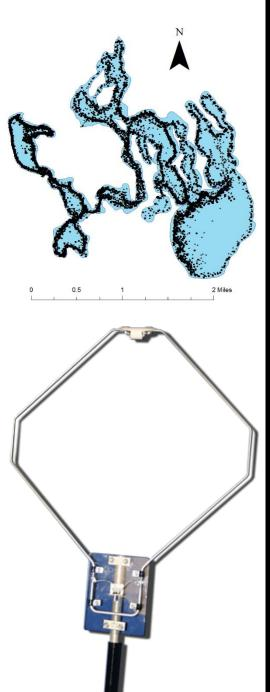
Tagged summary

Year	Tagged - Western	Tagged - Eastern
2015	3	7
2016	5	5
2017 •	5	5

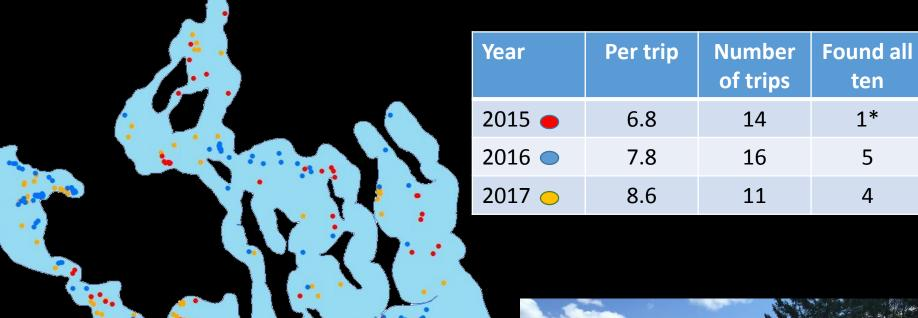






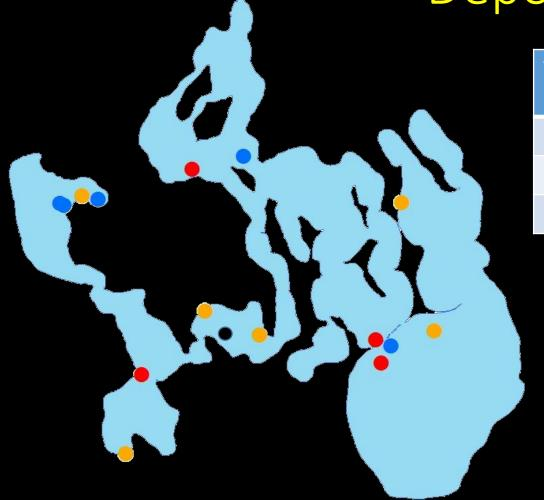


Transmitter locations



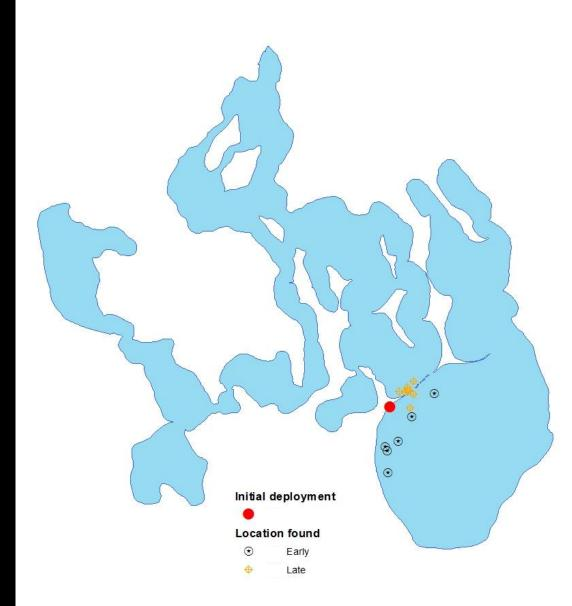


Deposited summary



Year	Deposited	Still implanted (May 30)
2015	4(1)	5
2016	5	5
2017 •	6	4

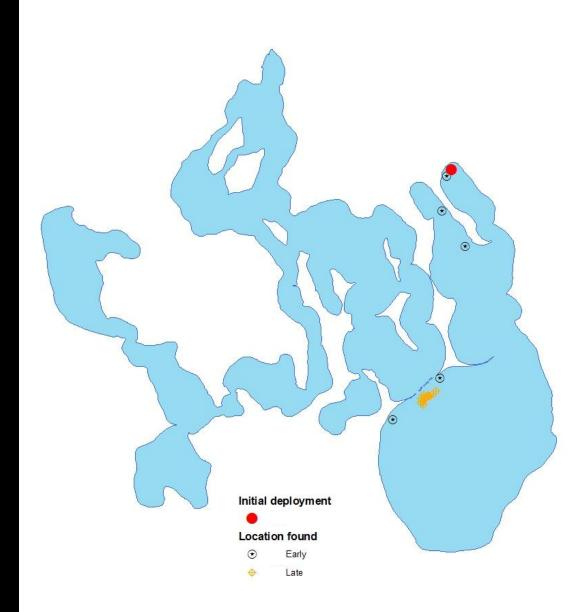
- Home range
 - 7 of 30 females



- Movement within a single basin
 - 13 of 30 females



- Movement within a single basin
 - 13 of 30 females

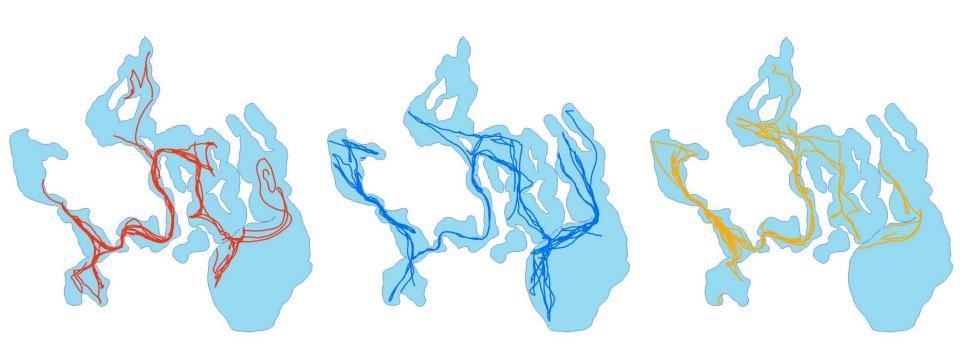


- Unlimited boundaries
 - 6 of 30 females



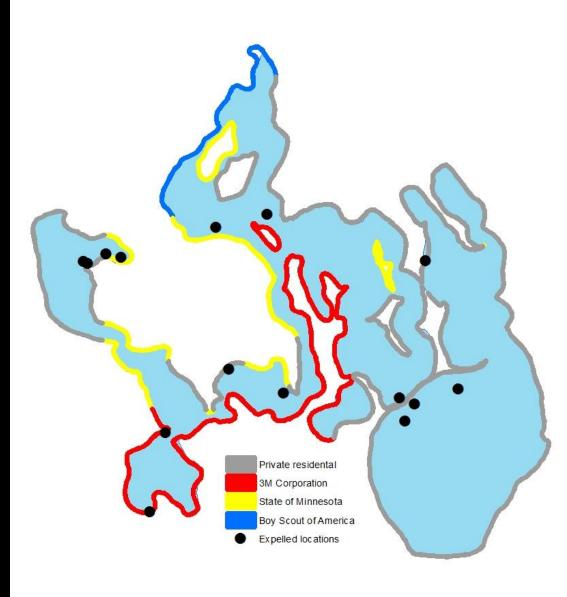
Distances (meters)

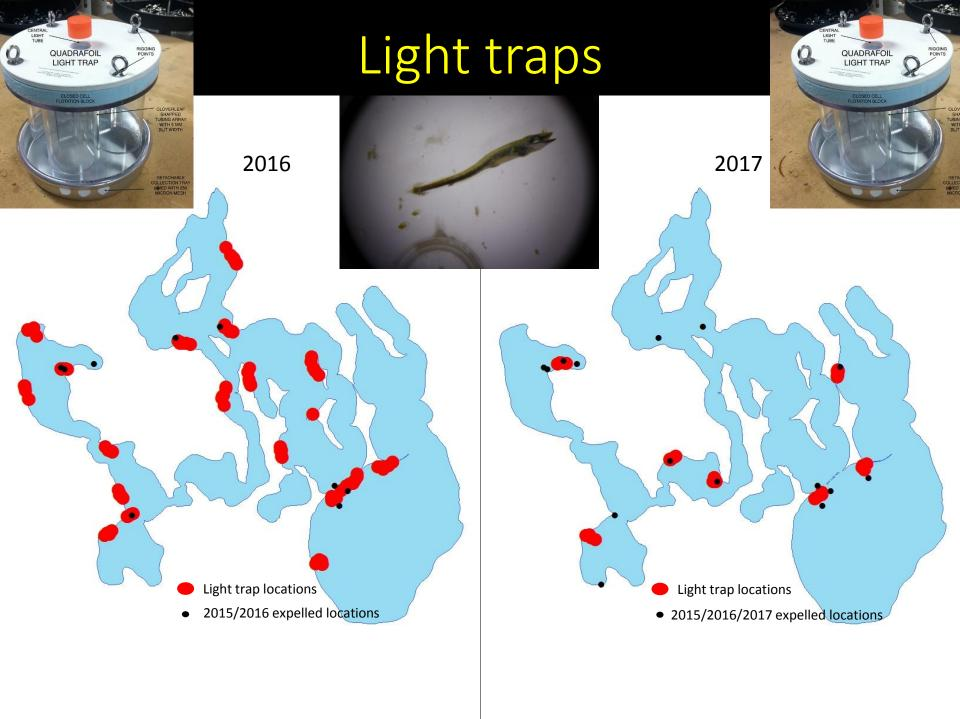
2015		2016		2017
301 – 2,679	Average	70 – 1,772	Average	79 – 1,489
3,825	Farthest	6,354	Farthest	3,484
602 – 10,683	Total	70 – 14,884	Total	238 – 10,426



Shoreline ownership

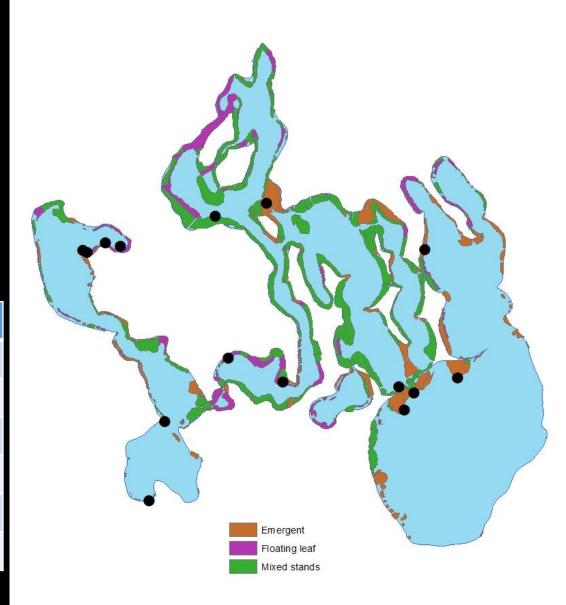
	Expelled locations	% of shoreline
Private residential	10	71
3M Corporation	2	15
State of Minnesota	3	10
Boy Scout of America	0	4





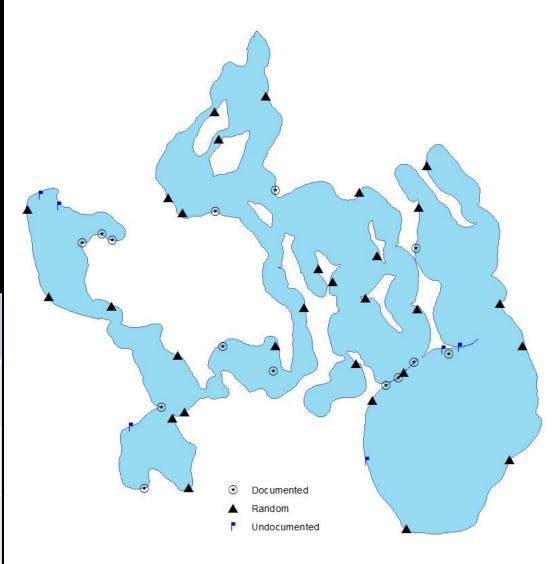
Emergent

	Expelled locations
Emergent	7
Floating leaf	2
Mixed	4
Nothing	2
Total	15

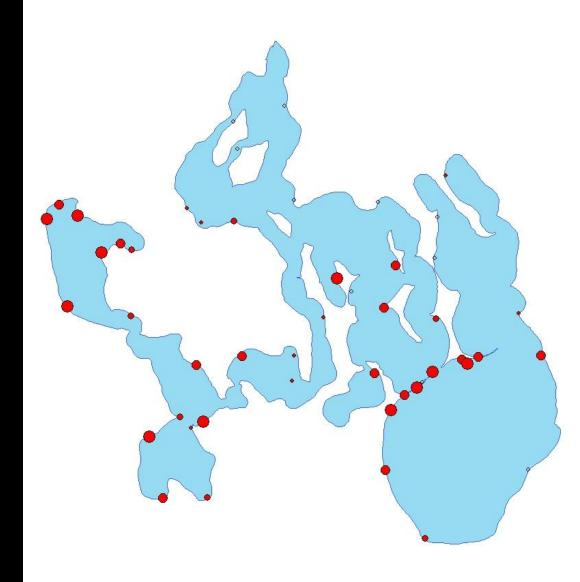


- Emergent
- Plots

Transect category	Number (Shallow, Middle, Deep)
Documented	14 (Chara, Chara, Coontail)
Random	29 (Chara, Bushy, Coontail)
Undocumented	6 (Chara, Chara, Chara)
Total	49 (Chara, Chara, Coontail)

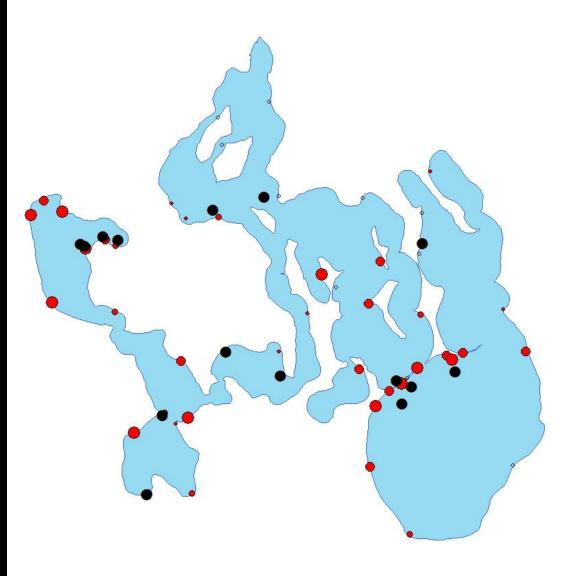


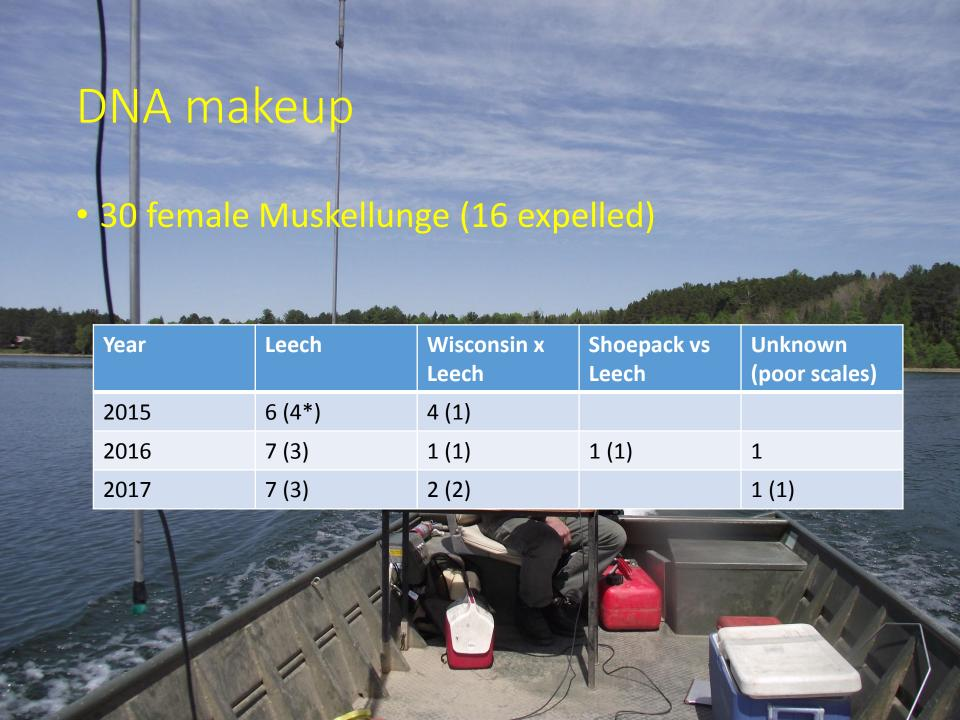
- Emergent
- Plots
- Chara Fall



- Emergent
- Plots
- Chara Fall

Rank	Documented (n)	Random (n)	Undocumented (n)
0	2	8	
1	1	7	
2	3	4	
3	4	5	4
4	4	5	2
Total	14	29	6
Avg	2.5	1.7	3.2







Acknowledgements

- MN DNR Fisheries Park Rapids
- MN DNR EWR Brainerd
- Hugh C. Becker Foundation



